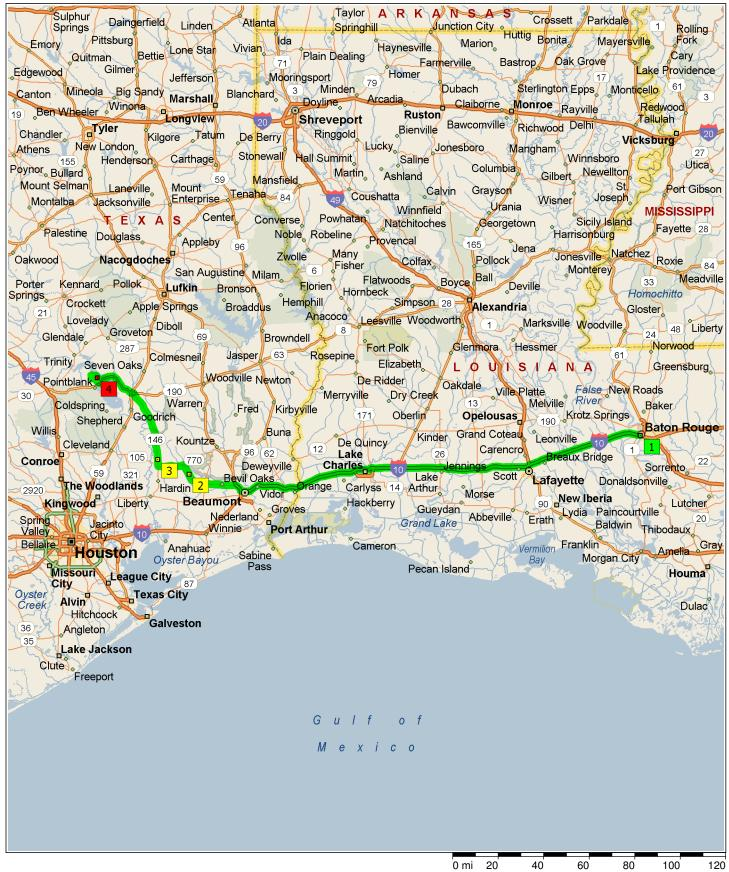
## BR To Waterwood National

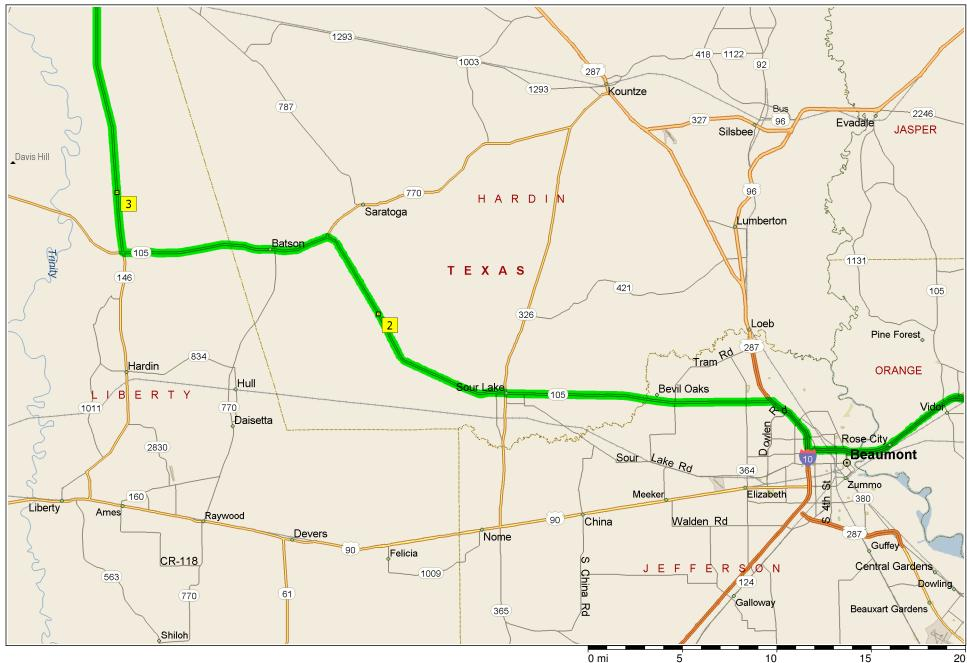
288.2 miles; 5 hours, 52 minutes



Copyright © and (P) 1988–2006 Microsoft Corporation and/or its suppliers. All rights reserved. http://www.microsoft.com/mappoint/ Portions © 1990–2005 InstallShield Software Corporation. All rights reserved. Certain mapping and direction data © 2005 NAVTEQ. All rights reserved. The Data for areas of Canada includes information taken with permission from Canadian authorities, including: © Her Majesty the Queen in Right of Canada, © Queen's Printer for Ontario. NAVTEQ and NAVTEQ ON BOARD are trademarks of NAVTEQ. © 2005 Tele Atlas North America, Inc. All rights reserved. Tele Atlas and Tele Atlas North America are trademarks of Tele Atlas, Inc.

9:00 AM	0.0 mi	1 Depart near Baton Rouge on I-10 (West) for 181.8 mi
11:36 AM	154.6 mi	Entering Texas
12:04 PM	181.8 mi	At exit 853A, take Ramp (RIGHT) onto US-287 [US-69] for 2.8 mi towards US-69 / Lufkin
12:07 PM	184.6 mi	Take Ramp (RIGHT) onto Eastex Fwy for 0.8 mi towards TX-105 / Sour La
12:08 PM	185.4 mi	Keep LEFT onto SR-105 for 22.8 mi
12:45 PM	208.1 mi	2 At SR-105, stay on SR-105 (North-West) for 5.0 mi
12:53 PM	213.1 mi	Keep STRAIGHT onto FM-770 [SR-105] for 2.9 mi
12:58 PM	216.0 mi	Keep STRAIGHT onto SR-105 for 8.1
1:11 PM	224.1 mi	Keep RIGHT onto Local road(s) for 54 yds
1:11 PM	224.1 mi	Bear RIGHT (North) onto SR-146 for 3.2 mi
1:16 PM	227.3 mi	3 At SR-146, stay on SR-146 (North) for 31.9 mi
2:08 PM	259.2 mi	Turn LEFT (West) onto US-190 [E Church St] for 19.5 mi
2:32 PM	278.7 mi	Turn RIGHT (North-West) onto FM-980 for 6.0 mi
2:42 PM	284.8 mi	Turn RIGHT (East) onto Waterwood Pkwy for 1.1 mi
2:45 PM	285.9 mi	Turn LEFT (East) onto Latrobe Dr, then immediately turn RIGHT (South-East) onto Waterwood Pkwy for 2.4 mi
2:52 PM	288.2 mi	4 Arrive near Pointblank

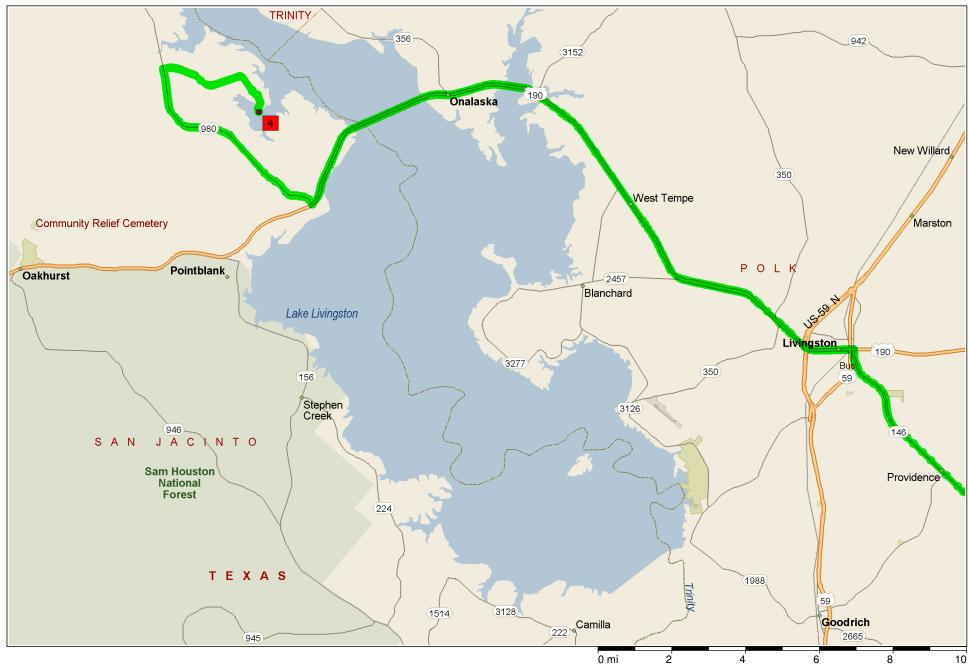
BR To Waterwood National



Copyright © and (P) 1988–2006 Microsoft Corporation and/or its suppliers. All rights reserved. http://www.microsoft.com/mappoint/

Portions © 1990–2005 InstallShield Software Corporation. All rights reserved. Certain mapping and direction data © 2005 NAVTEQ. All rights reserved. The Data for areas of Canada includes information taken with permission from Canadian authorities, including: © Her Majesty the Queen in Right of Canada, © Queen's Printer for Ontario. NAVTEQ and NAVTEQ ON BOARD are trademarks of NAVTEQ. © 2005 Tele Atlas North America, Inc. All rights reserved. Tele Atlas and Tele Atlas North America are trademarks of Tele Atlas, Inc.

## BR To Waterwood National



Copyright © and (P) 1988–2006 Microsoft Corporation and/or its suppliers. All rights reserved. http://www.microsoft.com/mappoint/ Portions © 1990–2005 InstallShield Software Corporation. All rights reserved. Certain mapping and direction data © 2005 NAVTEQ. All rights reserved. The Data for areas of Canada includes information taken with permission from Canadian authorities, including: © Her Majesty the Queen in Right of Canada, © Queen's Printer for Ontario. NAVTEQ and NAVTEQ ON BOARD are trademarks of NAVTEQ. © 2005 Tele Atlas North America, Inc. All rights reserved. Tele Atlas and Tele Atlas North America are trademarks of Tele Atlas, Inc.